



IN-LINE RETAIL SPACE FOR LEASE 19,900 +/- SF RETAIL BUILDING

DEMOGRAPHICS

Radius Ring	1 mile	3 miles	5 miles
Estimated Population	7,424	52,759	90,476
Avg. Household Income	\$74,228	\$96,163	\$93,912

DEMOGRAPHICS

Drive Time	5 minute	10 minute	15 minute
Estimated Population	22,221	74,221	170,888
Avg. Household Income	\$93,466	\$90,853	\$85,815

CLICK HERE TO VIEW MORE LISTING INFORMATION

- 1,900 SF In-LIne Retail Space
- 19,900 SF +/- Retail strip center in Shops of Liberty Commons - tenants include: uBreakiFix, Claire's, QZ Poke Ramen, Sleek Nails & Spa, Orange Theory Fitness, and McAlister's Deli
- Shops at Liberty Commons is anchored by Home Goods and Hobby Lobby
- Located in of the fastest growing areas in greater Kansas City with over one million square feet of traffic generators at this intersection including JC Penney, Kohl's, Home Depot, Walmart Supercenter, Super Target, Bed Bath & Beyond, Best Buy, Sprouts, and many others

For More Information Contact: DAKOTA GRIZZLE | 816.412.7395 | dgrizzle@blockandco.com ALEX BLOCK | 816.412.7373 | ablock@blockandco.com

DAVID BLOCK | 816.412.7400 | dblock@blockandco.com

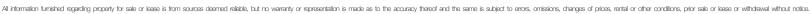
Block & Company, Inc., Realtors | 605 W. 47th Street, Ste. 200, Kansas City, MO 64112 | 816.753.6000 | www.blockandco.com

nation furnished regarding property for sale or lease is form sources deemed reliable, but no warranty or representation is made as to the accuracy thereof and the same is subject to errors, omissions, changes of prices, rental or other conditions, prior sale or lease or withdrawal without not



1,900 SF RETAIL SPACE PHOTOS







PROPERTY PHOTOS



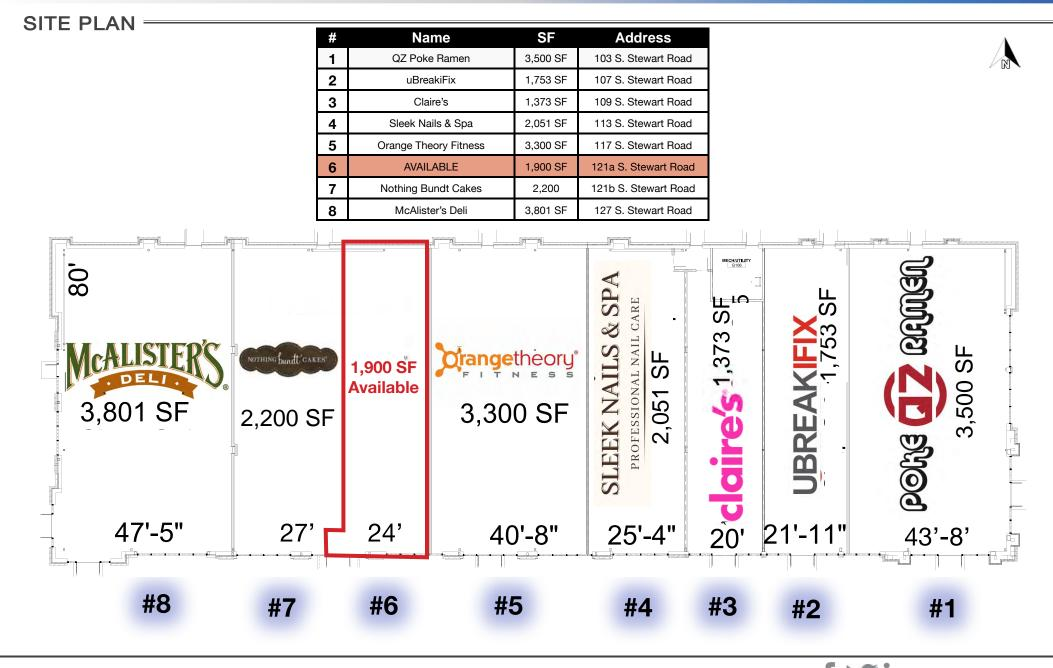


Block & Company, Inc., Realtors | 605 W. 47th Street, Ste. 200, Kansas City, MO 64112 | 816.753.6000 | www.blockandco.com

Al information furnished regarding property for sale or lease is from sources deemed reliable, but no warranty or representation is made as to the accuracy thereof and the same is subject to errors, omissions, changes of prices, rental or other conditions, prior sale or lease or withdrawal without r

1,900 SF Available





Block & Company, Inc., Realtors | 605 W. 47th Street, Ste. 200, Kansas City, MO 64112 | 816.753.6000 | www.blockandco.com

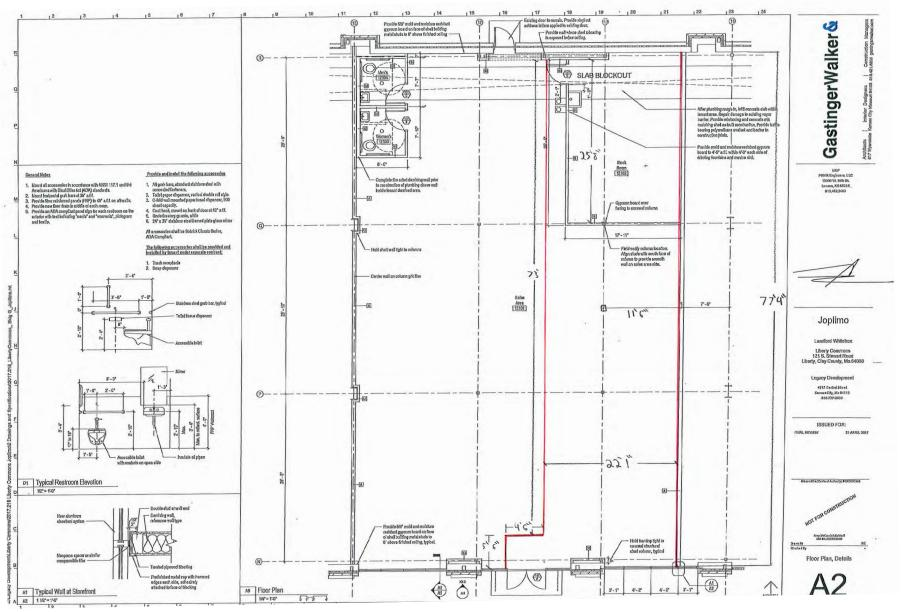
for sale or lease is from sources deemed reliable, but no warranty or representation is made as to the accuracy thereof and the same is subject to errors, omissions, changes of prices, rental or other conditions, prior sale or lease or withdrawal without notice.



All information furnished regarding property

SHOPS AT LIBERTY COMMONS I-35 & 152 Highway (SEQ), Liberty, Missouri

1,900 SF AS BUILT SKETCH



Block & Company, Inc., Realtors | 605 W. 47th Street, Ste. 200, Kansas City, MO 64112 | 816.753.6000 | www.blockandco.com

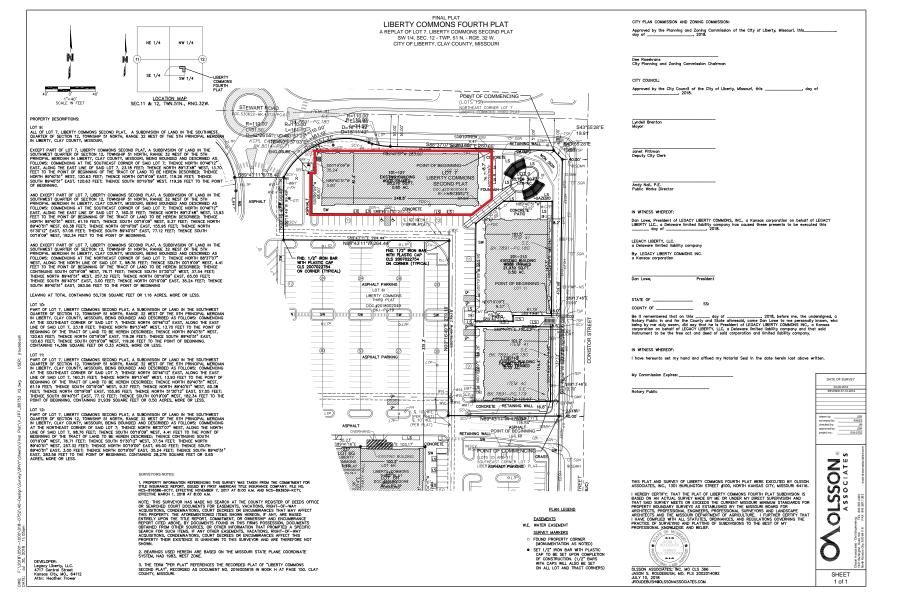


prior sale or lease or withdrawal

without



SURVEY -







AERIAL DRONE PHOTO =



Block & Company, Inc., Realtors | 605 W. 47th Street, Ste. 200, Kansas City, MO 64112 | 816.753.6000 | www.blockandco.com

deemed reliable, but no warranty





AERIAL DRONE PHOTO =







AERIAL DRONE PHOTO







AERIAL DRONE PHOTO





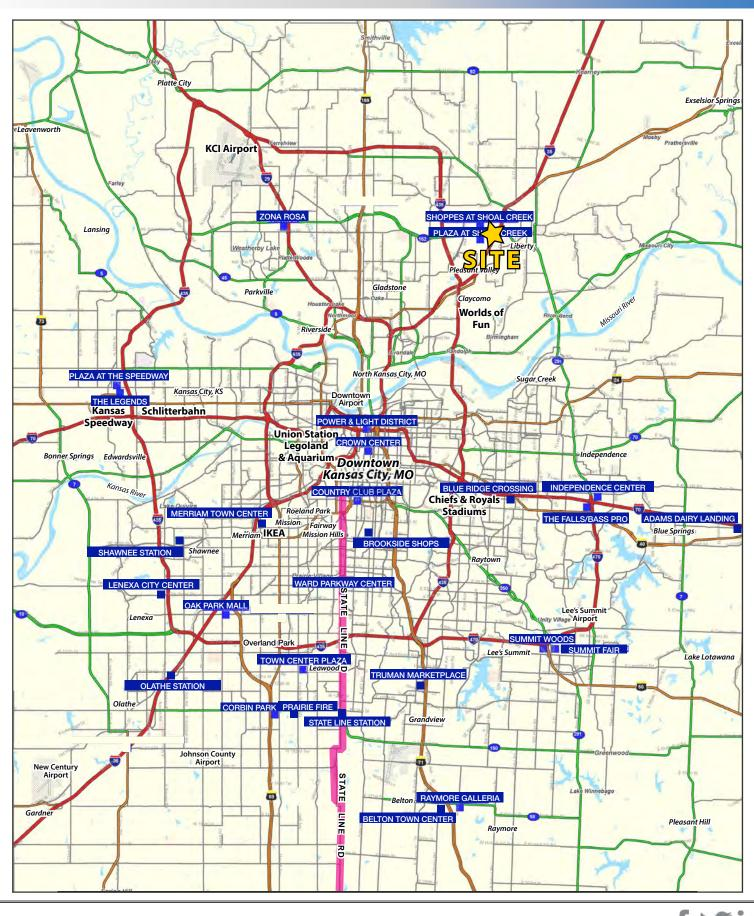


AERIAL







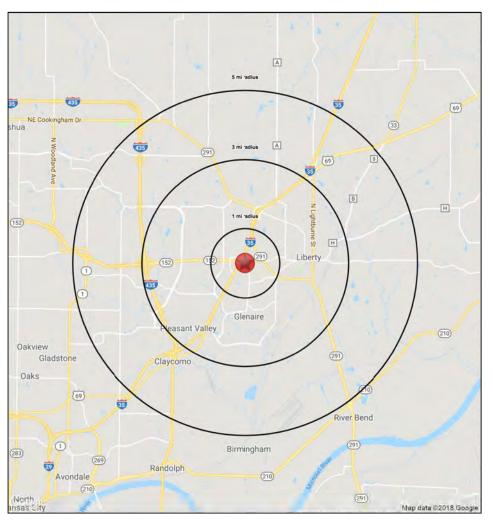


Block & Company, Inc., Realtors | 605 W. 47th Street, Ste. 200, Kansas City, MO 64112 | 816.753.6000 | www.blockandco.com

All information furnished regarding property for sale or lease is from sources deemed reliable, but no warranty or representation is made as to the accuracy thereof and the same is subject to errors, omissions, changes of prices, rental or other conditions, prior sale or lease or withdrawal without



1-3-5 MILE RADIUS RING MAP & DEMOS



103 S Stewart Rd	1 mi radius	3 mi radius	5 mi radius
Liberty, MO 64068	rudius	Tualus	ruulus
Population			
2022 Estimated Population	7,424	52,759	90,47
2027 Projected Population	7,603	54,538	94,84
2020 Census Population	7,300	52,127	89,21
2010 Census Population	5,753	45,028	75,14
Projected Annual Growth 2022 to 2027	0.5%	0.7%	1.09
Historical Annual Growth 2010 to 2022	2.4%	1.4%	1.79
2022 Median Age	41.0	36.3	35.8
Households			
2022 Estimated Households	3,152	19,569	33,768
2027 Projected Households	3,293	20,613	36,022
2020 Census Households	3,076	19,197	33,063
2010 Census Households	2,366	16,330	27,556
Projected Annual Growth 2022 to 2027	0.9%	1.1%	1.3%
Historical Annual Growth 2010 to 2022	2.8%	1.7%	1.9%
Race and Ethnicity			
2022 Estimated White	83.9%	83.1%	82.1%
2022 Estimated Black or African American	7.0%	6.1%	6.7%
2022 Estimated Asian or Pacific Islander	1.8%	3.6%	3.4%
2022 Estimated American Indian or Native Alaskan	0.3%	0.3%	0.3%
2022 Estimated Other Races	7.1%	6.9%	7.5%
2022 Estimated Hispanic	6.4%	6.2%	7.0%
Income			
2022 Estimated Average Household Income	\$74,228	\$96,163	\$93,912
2022 Estimated Median Household Income	\$65,885	\$91,253	\$91,132
2022 Estimated Per Capita Income	\$31,590	\$35,859	\$35,172
Education (Age 25+)			
2022 Estimated Elementary (Grade Level 0 to 8)	1.1%	2.4%	2.0%
2022 Estimated Some High School (Grade Level 9 to 11)	1.4%	2.5%	3.1%
2022 Estimated High School Graduate	25.7%	24.6%	25.7%
2022 Estimated Some College	23.0%	20.2%	21.09
2022 Estimated Associates Degree Only	10.0%	8.7%	8.79
2022 Estimated Bachelors Degree Only	25.4%	27.5%	25.49
2022 Estimated Graduate Degree	13.4%	14.1%	14.29
Business			
2022 Estimated Total Businesses	648	1,582	2,09
2022 Estimated Total Employees	7,596	18,134	23,27
2022 Estimated Employee Population per Business	11.7	11.5	11.
2022 Estimated Residential Population per Business	11.5	33.4	43.

This report was produced using data from private and government sources deemed to be reliable. The information herein is provided without repres

page 1 of 1

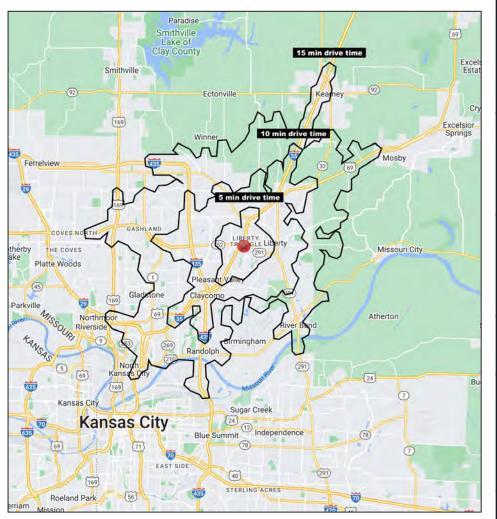
Block & Company, Inc., Realtors | 605 W. 47th Street, Ste. 200, Kansas City, MO 64112 | 816.753.6000 | www.blockandco.com



All information furnished regarding property for sale or lease is from sources deemed reliable, but no warranty or representation is made as to the accuracy thereof and the same is subject to errors, ornissions, changes of prices, rental or other conditions, prior sale or lease or withdrawal without notice.



5-10-15 MINUTE DRIVE TIME MAP & DEMOS



	5 min drive time	10 min drive time	15 min drive time
Liberty, MO 64068			
Population	00.004	74004	170.000
2022 Estimated Population	22,221	74,221	170,888
2027 Projected Population	22,858	77,066	180,911
2020 Census Population	21,595	73,326	167,931
2010 Census Population	18,326	62,367	145,094
Projected Annual Growth 2022 to 2027	0.6%	0.8%	1.2%
Historical Annual Growth 2010 to 2022	1.8%	1.6%	1.5%
2022 Median Age	38.5	35.9	37.1
Households			
2022 Estimated Households	8,820	28,009	67,498
2027 Projected Households	9,243	29,614	72,804
2020 Census Households	8,526	27,462	65,808
2010 Census Households	7,085	22,975	56,781
Projected Annual Growth 2022 to 2027	1.0%	1.1%	1.6%
Historical Annual Growth 2010 to 2022	2.0%	1.8%	1.6%
Race and Ethnicity			
2022 Estimated White	84.0%	82.1%	79.1%
2022 Estimated Black or African American	6.3%	6.8%	8.8%
2022 Estimated Asian or Pacific Islander	2.6%	3.3%	3.6%
2022 Estimated American Indian or Native Alaskan	0.3%	0.3%	0.4%
2022 Estimated Other Races	6.8%	7.5%	8.2%
2022 Estimated Hispanic	6.1%	6.9%	7.8%
Income			
2022 Estimated Average Household Income	\$93,466	\$90,853	\$85,815
2022 Estimated Median Household Income	\$79,978	\$87,989	\$81,098
2022 Estimated Per Capita Income	\$37,210	\$34,429	\$33,977
Education (Age 25+)			
2022 Estimated Elementary (Grade Level 0 to 8)	2.1%	2.3%	2.1%
2022 Estimated Some High School (Grade Level 9 to 11)	1.8%	3.1%	4.3%
2022 Estimated High School Graduate	25.9%	26.0%	26.7%
2022 Estimated Some College	21.2%	21.4%	21.9%
2022 Estimated Associates Degree Only	8.4%	8.6%	8.6%
2022 Estimated Bachelors Degree Only	27.1%	25.3%	23.7%
2022 Estimated Graduate Degree	13.6%	13.2%	12.7%
Business			
2022 Estimated Total Businesses	1,117	1,934	4,332
2022 Estimated Total Employees	12,402	22,785	51,501
2022 Estimated Employee Population per Business	11.1	11.8	11.9
2022 Estimated Residential Population per Business	19.9	38.4	39.5

